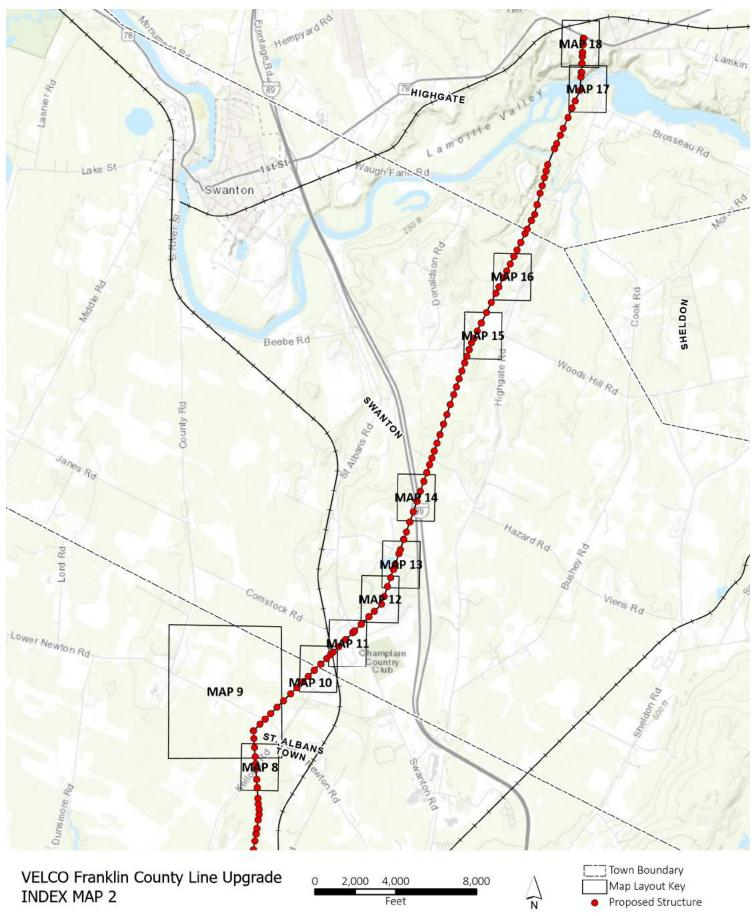


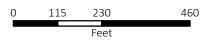
Index Map 1: Georgia and St. Albans Town, VT



Index Map 2: St. Albans Town, Swanton, and Highgate, VT




VELCO Franklin County Line Upgrade - MAP 1: Decker Road / Plains Road Corridor Crossings - Georgia, VT







<u>Viewpoint 1:</u> Approximately 180° panoramic view from Decker Road, panning from south (left) to north (right). The orange rectangle represents the image below, which is captured with a 50mm lens.



Viewpoint 1: View from Decker Road east of the ROW, looking northwest. (50mm)





<u>Viewpoint 2:</u> Approximately 180° panoramic view from Decker Road, panning from south (left) to north (right). The orange rectangle represents the image below, which is captured with a 50mm lens.



Viewpoint 2: View from Decker Road at the east edge of ROW corridor, looking south. (50mm)





<u>Viewpoint 3:</u> Approximately 180° panoramic view from Decker Road, panning from northwest (left) to southeast (right). The orange rectangle represents the image below, which is captured with a 50mm lens.



<u>Viewpoint 3:</u> View from Decker Road looking north towards structure Ex. 215. (50mm)






<u>Viewpoint 4:</u> Approximately 180° panoramic view from Plains Road, panning from north (left) to south (right). The orange rectangle represents the image below, which is captured with a 50mm lens.



<u>Viewpoint 4:</u> View from Plains Road looking east towards structure Ex. 217. (50mm)

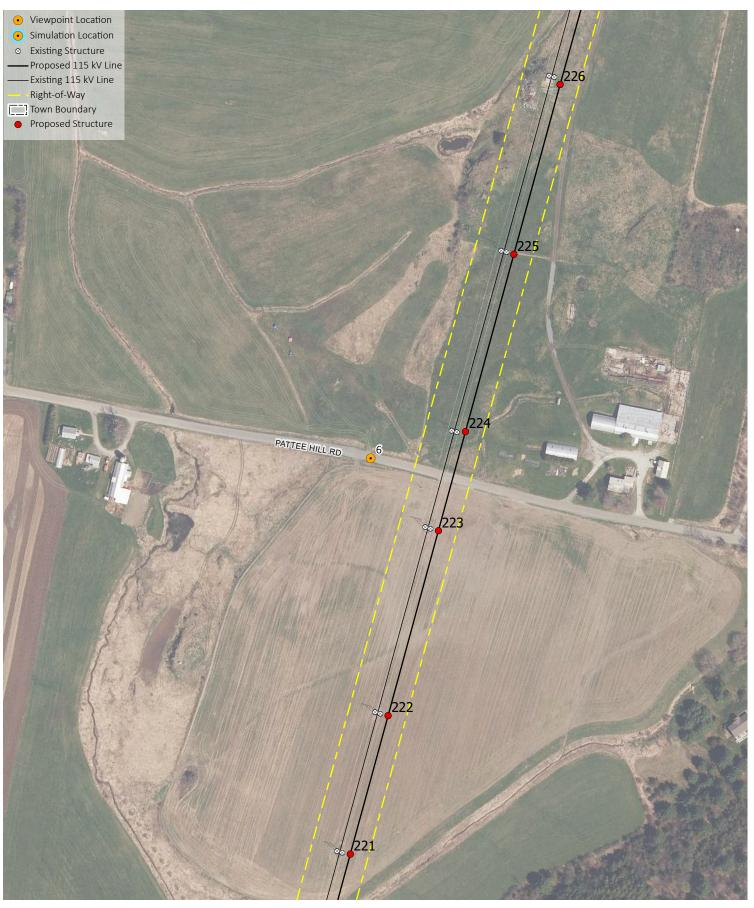


<u>Viewpoint 5:</u> Approximately 180° panoramic view from Plains Road, panning from southwest (left) to northeast (right). The orange rectangle represents the image below, which is captured with a 50mm lens.



Viewpoint 5: View from Plains Road looking southwest towards structure Ex. 216. (50mm)





VELCO Franklin County Line Upgrade - MAP 2: Pattee Hill Road Corridor Crossing - Georgia, VT



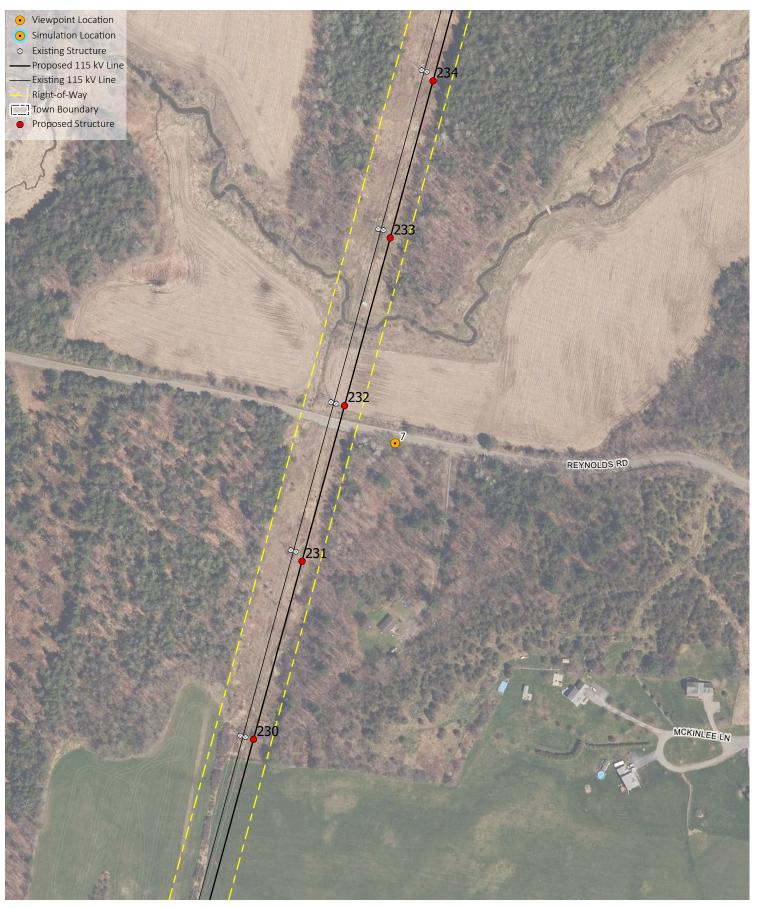


<u>Viewpoint 6:</u> Approximately 180° panoramic view from Pattee Hill Road, panning from north (left) to south (right). The orange rectangle represents the image below, which is captured with a 50mm lens.



Viewpoint 6: View from Pattee Hill Road looking northeast towards structure Ex. 224. (50mm)





VELCO Franklin County Line Upgrade - MAP 3: Reynolds Road Corridor Crossing - Georgia, VT





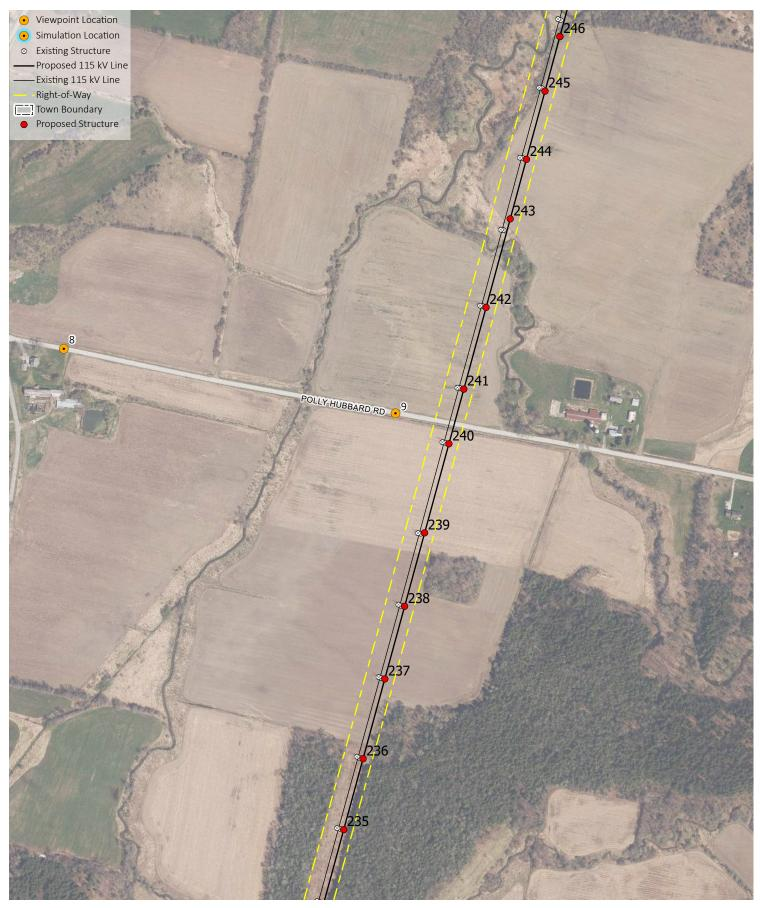


<u>Viewpoint 7:</u> Approximately 180° panoramic view from Reynolds Road, panning from west (left) to east (right). The orange rectangle represents the image below, which is captured with a 50mm lens.

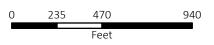


Viewpoint 7: View from Reynolds Road looking northwest towards structure Ex. 232. (50mm)





VELCO Franklin County Line Upgrade - MAP 4:Polly Hubbard Road Corridor Crossing - Georgia, VT





<u>Viewpoint 8:</u> Approximately 180° panoramic view from Polly Hubbard Road panning from north (left) to south (right). The orange rectangle represents the image below, which is captured with a 50mm lens.



Viewpoint 8: View from Polly Hubbard Road looking east towards the Project. (50mm)





<u>Viewpoint 9:</u> Approximately 180° panoramic view from Polly Hubbard Road, panning from north (left) to south (right). The orange rectangle represents the image below, which is captured with a 50mm lens.



Viewpoint 9: View from Polly Hubbard Road looking northeast towards structure Ex. 241. (50mm)





VELCO Franklin County Line Upgrade - MAP 5: Mill River Road / Falls Road Corridor Crossings - Georgia, VT







<u>Viewpoint 10:</u> Approximately 180° panoramic view from Mill River Road, panning from north (left) to south (right). The orange rectangle represents the image below, which is captured with a 50mm lens.



Viewpoint 10: View from Mill River Road looking east towards structure Ex. 267. (50mm)





<u>Viewpoint 11:</u> Approximately 180° panoramic view from Mill River Road, panning from south (left) to north (right). The orange rectangle represents the image below, which is captured with a 50mm lens.



Viewpoint 11: View from Mill River Road looking north towards structure Ex. 268. (50mm)



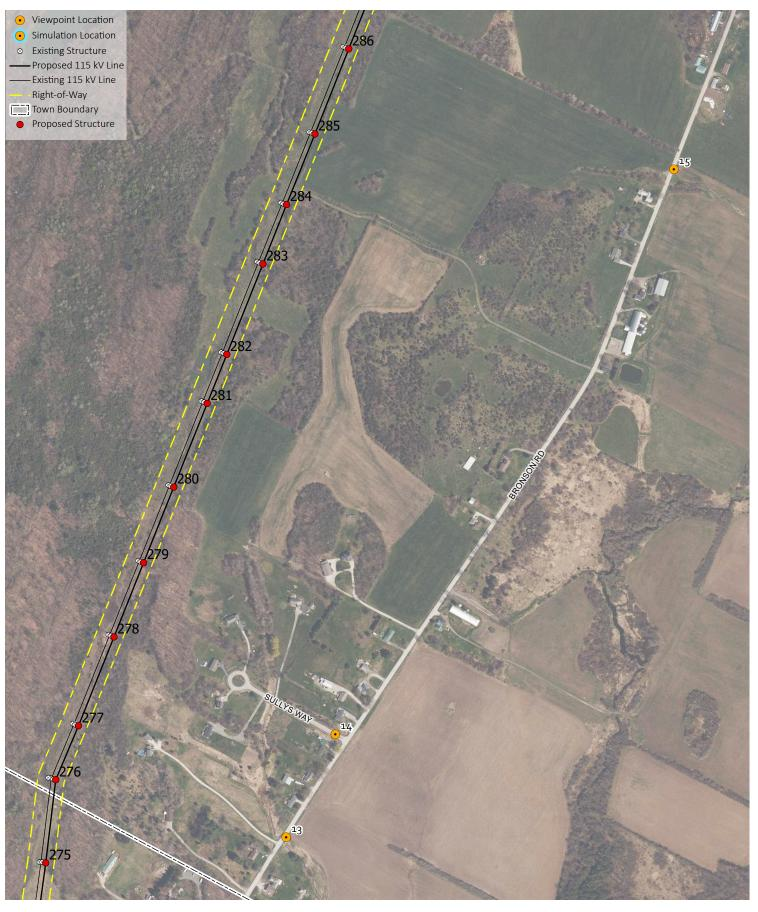


<u>Viewpoint 12:</u> Approximately 180° panoramic view from Mill River Road, panning from south (left) to north (right). The orange rectangle represents the image below, which is captured with a 50mm lens.




Viewpoint 12: View from Mill River Road looking southwest towards structure Ex. 266. (50mm)





VELCO Franklin County Line Upgrade - MAP 6: Bronson Road - St. Albans Town, VT








<u>Viewpoint 13:</u> Approximately 180° panoramic view from Bronson Road east of the Project, panning from southwest (left) to northeast (right). The orange rectangle represents the image below, which is captured with a 50mm lens.



Viewpoint 13: View from Bronson Road looking northwest towards structure Ex. 278. (50mm)





<u>Viewpoint 14:</u> Approximately 180° panoramic view from Sully's Way immediately west of Bronson Road, panning from south (left) to north (right). The orange rectangle represents the image below, which is captured with a 50mm lens.



Viewpoint 14: View from Sully's Way looking west towards structure Ex. 277. (50mm)

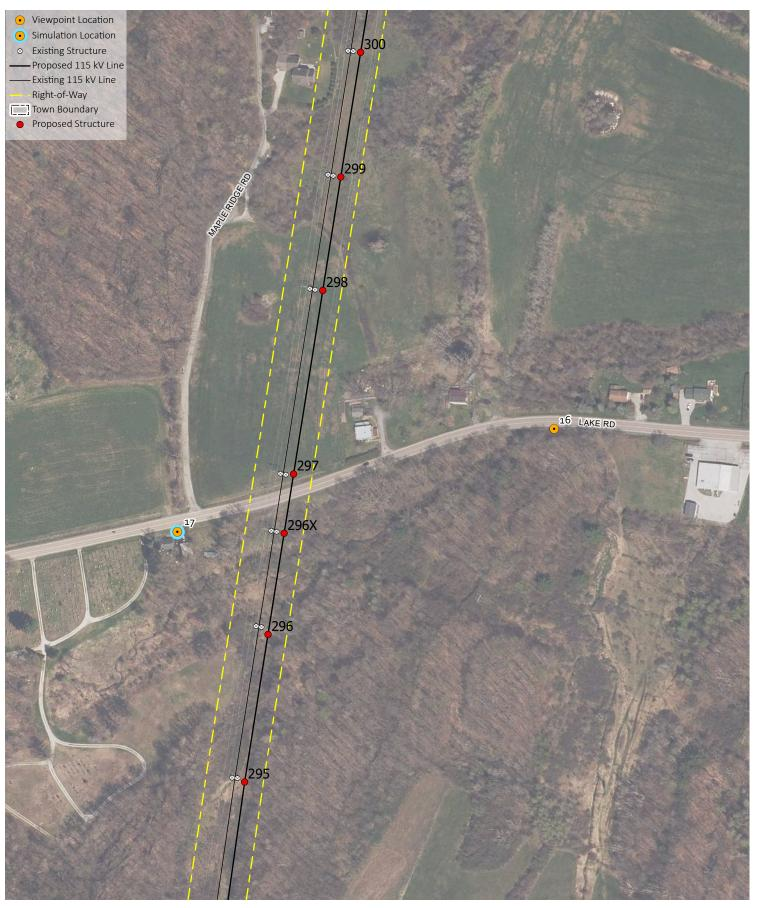


<u>Viewpoint 15:</u> Approximately 180° panoramic view from Bronson Road east of the Project, panning from southwest (left) to northeast (right). The orange rectangle represents the image below, which is captured with a 50mm lens.



Viewpoint 15: View from Bronson Road looking west towards structure Ex. 285. (50mm)





VELCO Franklin County Line Upgrade - MAP 7: Lake Road Corridor Crossings - St. Albans Town, VT





<u>Viewpoint 16:</u> Approximately 180° panoramic view from Lake Road (VT Route 36), panning from southeast (left) to northeast (right). The orange rectangle represents the image below, which is captured with a 50mm lens.



Viewpoint 16: View from Lake Road (VT Route 36) looking southwest towards structure Ex. 297. (50mm)



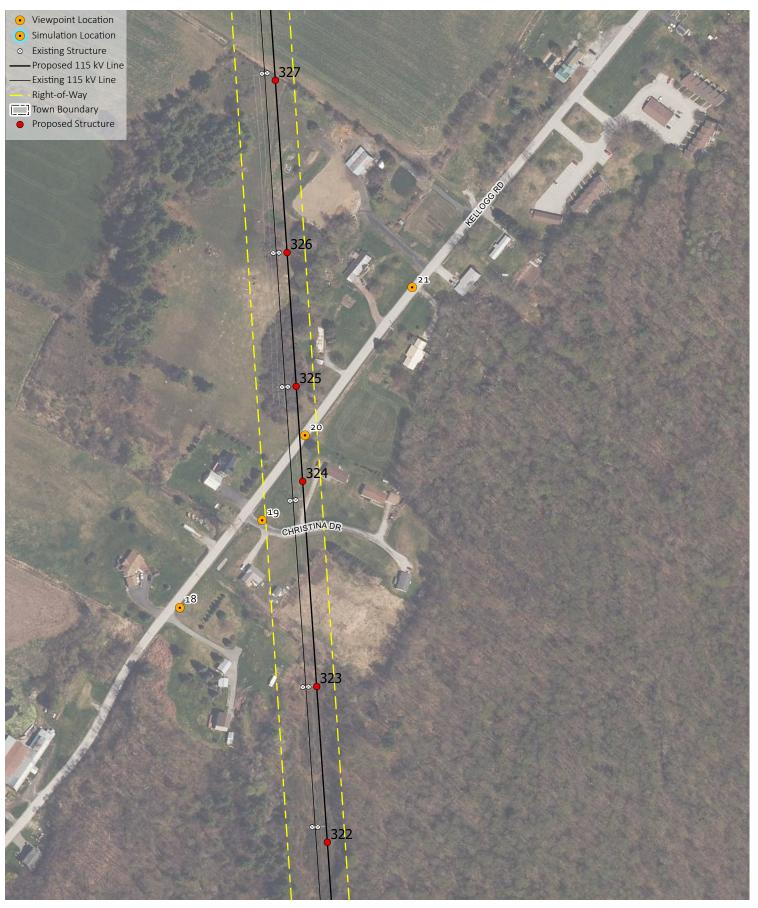


<u>Viewpoint 17:</u> Approximately 180° panoramic view from Lake Road (VT Route 36), panning from north (left) to south (right). The orange rectangle represents the image below, which is captured with a 50mm lens.



Viewpoint 17: View from Lake Road (VT Route 36) looking east towards structure Ex. 297. (50mm)





VELCO Franklin County Line Upgrade - MAP 8: Kellogg Road Corridor Crossings - St. Albans Town, VT








<u>Viewpoint 18:</u> Approximately 180° panoramic view from Kellogg Road, panning from northwest (left) to southeast (right). The orange rectangle represents the image below, which is captured with a 50mm lens.



<u>Viewpoint 18:</u> View from Kellogg Road looking northeast towards structure Ex. 324. (50mm)





<u>Viewpoint 19:</u> Approximately 180° panoramic view from Christina Drive, panning from northwest (left) to southeast (right). The orange rectangle represents the image below, which is captured with a 50mm lens.



Viewpoint 19: View from Christina Drive looking northeast towards structure Ex. 324. (50mm)





<u>Viewpoint 20:</u> Approximately 180° panoramic view from Kellogg Road, panning from southeast (left) to northwest (right). The orange rectangle represents the image below, which is captured with a 50mm lens.



<u>Viewpoint 20:</u> View from Kellogg Road looking south towards structure Ex. 324. (50mm)



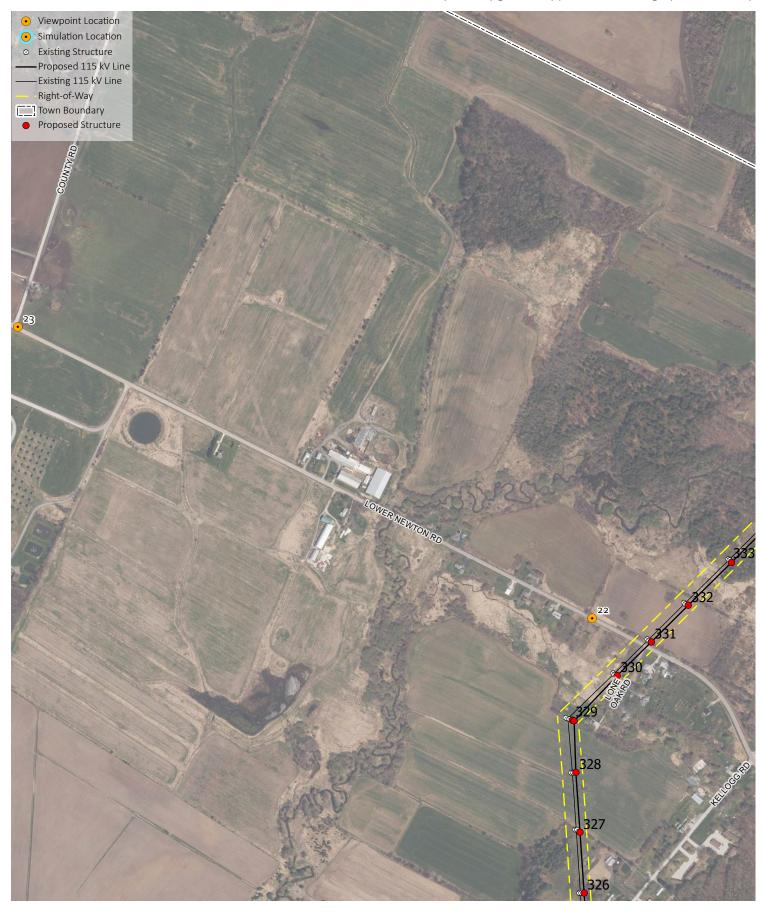


<u>Viewpoint 21:</u> Approximately 180° panoramic view from Kellogg Road, panning from southeast (left) to northwest (right). The orange rectangle represents the image below, which is captured with a 50mm lens.

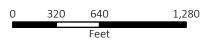


<u>Viewpoint 21:</u> View from Kellogg Road looking northwest towards structure Ex. 327. (50mm)





VELCO Franklin County Line Upgrade - MAP 9: Lower Newton Road Corridor Crossing - St. Albans Town, VT





<u>Viewpoint 22:</u> Approximately 180° panoramic view from Lower Newton Road (VT Route 38), panning from northeast (left) to southwest (right). The orange rectangle represents the image below, which is captured with a 50mm lens.



Viewpoint 22: View from Lower Newton Road (VT Route 38) looking northeast towards structure Ex. 332. (50mm)

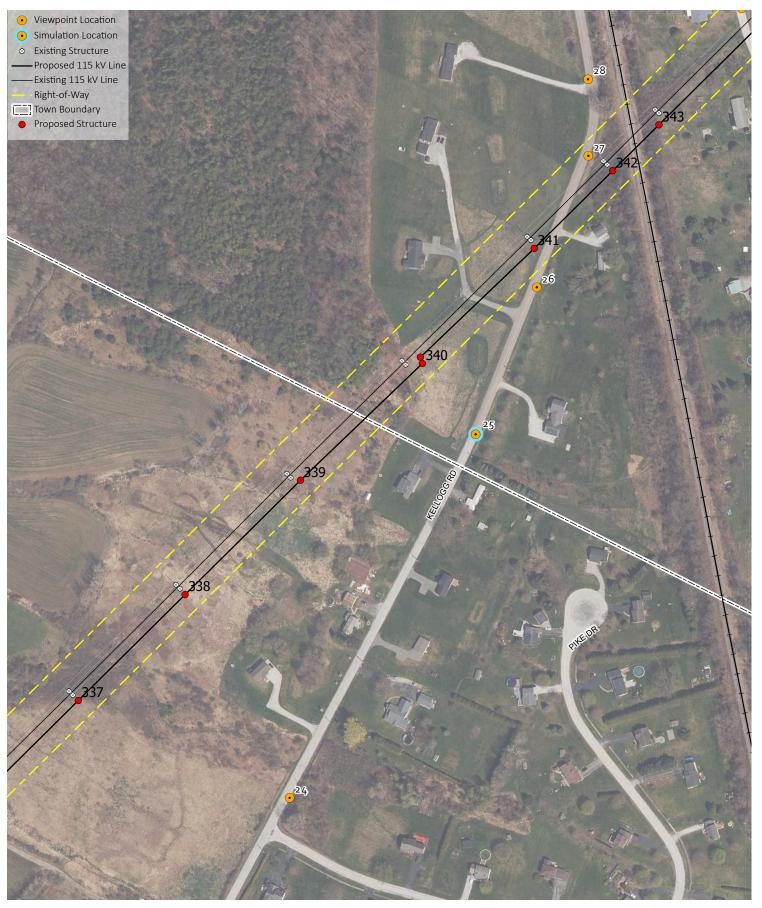




<u>Viewpoint 23:</u> Approximately 180° panoramic view from Lower Newton Road (VT Route 38), panning from north (left) to south (right). The orange rectangle represents the image below, which is captured with a 50mm lens.



<u>Viewpoint 23:</u> View from Lower Newton Road (VT Route 38) looking southeast toward the Project. (50mm)



VELCO Franklin County Line Upgrade - MAP 10: Kellogg Road Corridor Crossing - St. Albans Town / Swanton, VT







<u>Viewpoint 24:</u> Approximately 180° panoramic view from Kellogg Road, panning from southwest (left) to northeast (right). The orange rectangle represents the image below, which is captured with a 50mm lens.



Viewpoint 24: View from Kellogg Road looking west towards structure Ex. 336. (50mm)





<u>Viewpoint 25:</u> Approximately 180° panoramic view from Kellogg Road, panning from southwest (left) to northeast (right). The orange rectangle represents the image below, which is captured with a 50mm lens.



Viewpoint 25: View from Kellogg Road looking north towards structure Ex. 341. (50mm)





<u>Viewpoint 25:</u> Approximately 180° panoramic view from Kellogg Road, panning from southwest (left) to northeast (right). The orange rectangle represents the image below, which is captured with a 50mm lens.



Viewpoint 25: View from Kellogg Road looking north towards structure Ex. 341. (50mm)





<u>Viewpoint 26:</u> Approximately 180° panoramic view from Kellogg Road, panning from southwest (left) to northeast (right). The orange rectangle represents the image below, which is captured with a 50mm lens.



Viewpoint 26: View from Kellogg Road looking northeast towards structure Ex. 342. (50mm)





<u>Viewpoint 27:</u> Approximately 180° panoramic view from Kellogg Road, panning from south (left) to north (right). The orange rectangle represents the image below, which is captured with a 50mm lens.



Viewpoint 27: View from Kellogg Road looking southwest towards structure Ex. 341. (50mm)



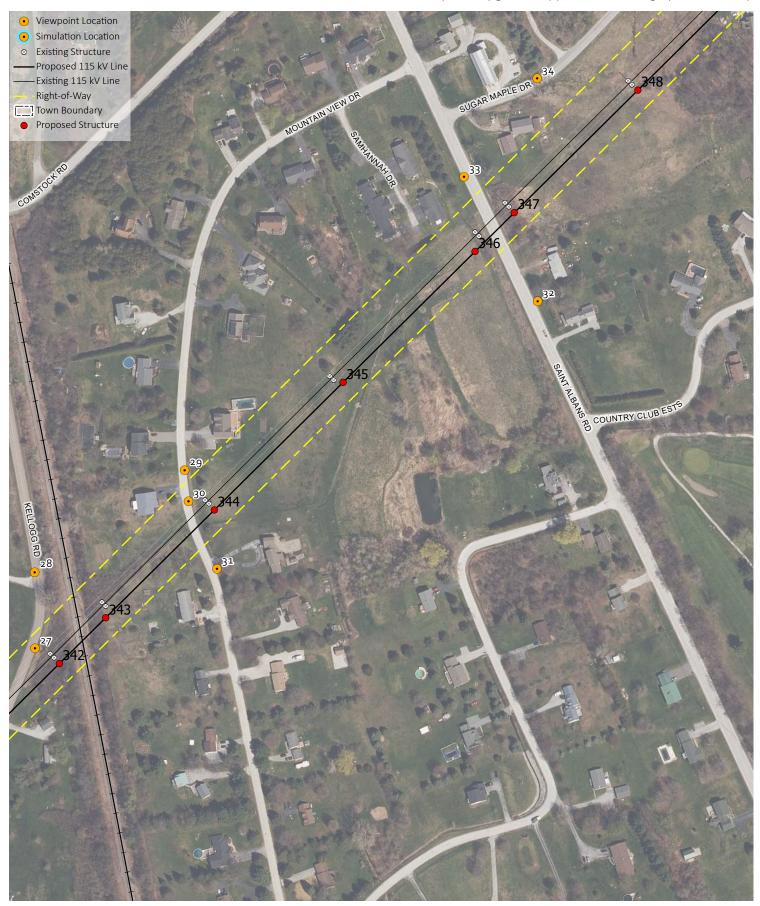


<u>Viewpoint 28:</u> Approximately 180° panoramic view from Kellogg Road, panning from east (left) to west (right). The orange rectangle represents the image below, which is captured with a 50mm lens.

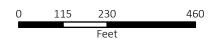


Viewpoint 28: View from Kellogg Road looking south towards structure Ex. 342 (50mm)





VELCO Franklin County Line Upgrade - MAP 11: Mountain View Drive / St. Albans Road (Route 7) Corridor Crossings -Swanton, VT







<u>Viewpoint 29:</u> Approximately 180° panoramic view from Mountain View Drive, panning from northeast (left) to southwest (right). The orange rectangle represents the image below, which is captured with a 50mm lens.



Viewpoint 29: View from Mountain View Drive looking southeast towards structure Ex. 344. (50mm)





<u>Viewpoint 30:</u> Approximately 180° panoramic view from Mountain View Drive, panning from northeast (left) to southwest (right). The orange rectangle represents the image below, which is captured with a 50mm lens.



<u>Viewpoint 30:</u> View from Mountain View Drive looking southwest towards structure Ex. 343. (50mm)





<u>Viewpoint 31:</u> Approximately 180° panoramic view from Mountain View Drive, panning from south (left) to north (right). The orange rectangle represents the image below, which is captured with a 50mm lens.



<u>Viewpoint 31:</u> View from Mountain View Drive looking west towards structure Ex. 343. (50mm)





<u>Viewpoint 32:</u> Approximately 180° panoramic view from St. Albans Road (Route 7), panning from south (left) to north (right). The orange rectangle represents the image below, which is captured with a 50mm lens.



<u>Viewpoint 32:</u> View from St. Albans Road (Route 7) looking northwest towards structure Ex. 346. (50mm)



<u>Viewpoint 33:</u> Approximately 180° panoramic view from St. Albans Road (Route 7), panning from northeast (left) to southwest (right). The orange rectangle represents the image below, which is captured with a 50mm lens.



Viewpoint 33: View from St. Albans Road (Route 7) looking south towards structure Ex. 346. (50mm)



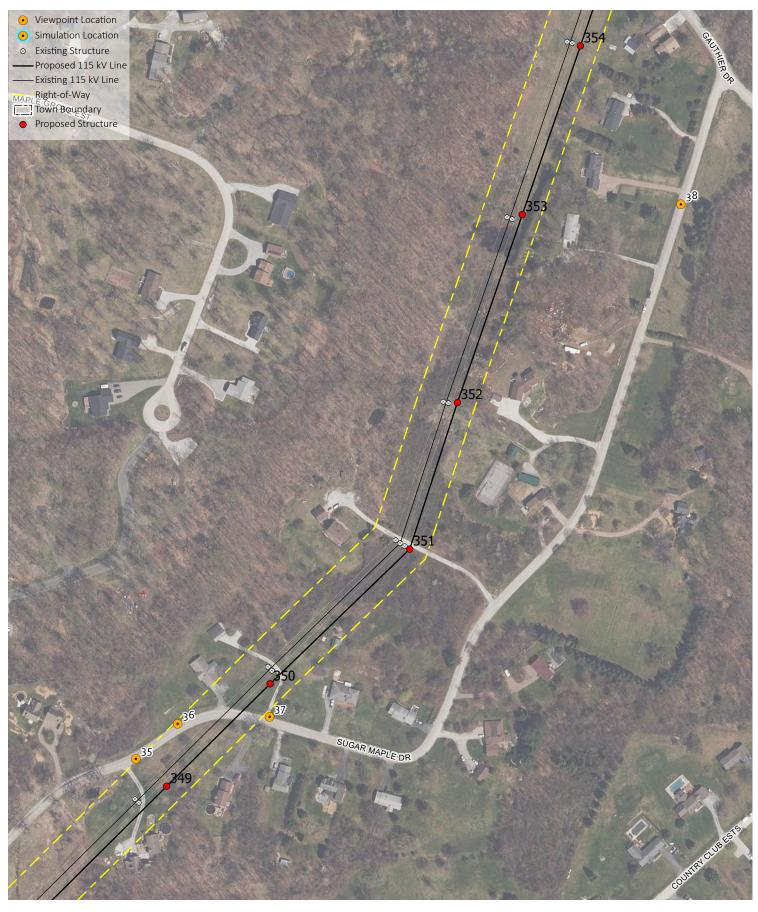


<u>Viewpoint 34:</u> Approximately 180° panoramic view from Sugar Maple Drive, panning from north (left) to south (right). The orange rectangle represents the image below, which is captured with a 50mm lens.

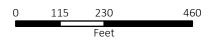


Viewpoint 34: View from Sugar Maple Drive looking northeast towards structure Ex. 348. (50mm)





VELCO Franklin County Line Upgrade - MAP 12: Sugar Maple Drive Corridor Crossing - Swanton, VT







<u>Viewpoint 35:</u> Approximately 180° panoramic view from Sugar Maple Drive, panning from northeast (left) to southwest (right). The orange rectangle represents the image below, which is captured with a 50mm lens.



Viewpoint 35: View from Sugar Maple Drive looking southeast towards structure Ex. 349. (50mm)





<u>Viewpoint 35:</u> Approximately 180° panoramic view from Sugar Maple Drive, panning from northeast (left) to southwest (right). The orange rectangle represents the image below, which is captured with a 50mm lens.



Viewpoint 35: View from Sugar Maple Drive looking southeast towards structure Ex. 349. (50mm)





<u>Viewpoint 35:</u> Approximately 180° panoramic view from Sugar Maple Drive, panning from northeast (left) to southwest (right). The orange rectangle represents the image below, which is captured with a 50mm lens.



Viewpoint 35: View from Sugar Maple Drive looking northeast towards structure Ex. 350. (50mm)





<u>Viewpoint 36:</u> Approximately 180° panoramic view from Sugar Maple Drive, panning from northeast (left) to southwest (right). The orange rectangle represents the image below, which is captured with a 50mm lens.



Viewpoint 36: View from Sugar Maple Drive looking south towards structure Ex. 349. (50mm)





<u>Viewpoint 37:</u> Approximately 180° panoramic view from Sugar Maple Drive, panning from southwest (left) to northeast (right). The orange rectangle represents the image below, which is captured with a 50mm lens.



Viewpoint 37: View from Sugar Maple Drive looking north towards structure Ex. 350. (50mm)





<u>Viewpoint 38:</u> Approximately 180° panoramic view from Sugar Maple Drive, panning from southwest (left) to northeast (right). The orange rectangle represents the image below, which is captured with a 50mm lens.




Viewpoint 38: View from Sugar Maple Drive looking northwest towards structure Ex. 354. (50mm)





VELCO Franklin County Line Upgrade - MAP 13: Gauthier Drive Corridor Crossing - Swanton, VT







<u>Viewpoint 39:</u> Approximately 180° panoramic view from Gauthier Drive, panning from south (left) to north (right). The orange rectangle represents the image below, which is captured with a 50mm lens.



<u>Viewpoint 39:</u> View from Gauthier Drive looking north. (50mm)





<u>Viewpoint 40:</u> Approximately 180° panoramic view from Gauthier Drive, panning from southwest (left) to northeast (right). The orange rectangle represents the image below, which is captured with a 50mm lens.



Viewpoint 40: View from Gauthier Drive looking northeast. (50mm)





<u>Viewpoint 41:</u> Approximately 180° panoramic view from Gauthier Drive, panning from northeast (left) to southwest (right). The orange rectangle represents the image below, which is captured with a 50mm lens.




Viewpoint 41: View from Gauthier Drive looking southwest. (50mm)






<u>Viewpoint 41:</u> Approximately 180° panoramic view from Gauthier Drive, panning from northeast (left) to southwest (right). The orange rectangle represents the image below, which is captured with a 50mm lens.



Viewpoint 41: View from Gauthier Drive looking southwest. (50mm)





<u>Viewpoint 41:</u> Approximately 180° panoramic view from Gauthier Drive, panning from west (left) to east (right). The orange rectangle represents the image below, which is captured with a 50mm lens.



<u>Viewpoint 41:</u> View from Gauthier Drive looking north at structure Ex. 357. (50mm)



<u>Viewpoint 42:</u> Approximately 180° panoramic view from Bachand Road, panning from northeast (left) to southwest (right). The orange rectangle represents the image below, which is captured with a 50mm lens.



<u>Viewpoint 42:</u> View from Bachand Road looking south along Gauthier Drive. (50mm)






<u>Viewpoint 43:</u> Approximately 180° panoramic view from Gauthier Drive, panning from west (left) to east (right). The orange rectangle represents the image below, which is captured with a 50mm lens.



Viewpoint 43: View from Gauthier Drive looking north towards structure Ex. 358. (50mm)





VELCO Franklin County Line Upgrade - MAP 14: Interstate 89 S / Interstate 89 N Corridor Crossings - Swanton, VT







<u>Viewpoint 44:</u> Approximately 180° panoramic view from I-89 northbound, panning from southwest (left) to northeast (right). The orange rectangle represents the image below, which is captured with a 50mm lens.



Viewpoint 44: View from I-89 northbound looking north. (50mm)

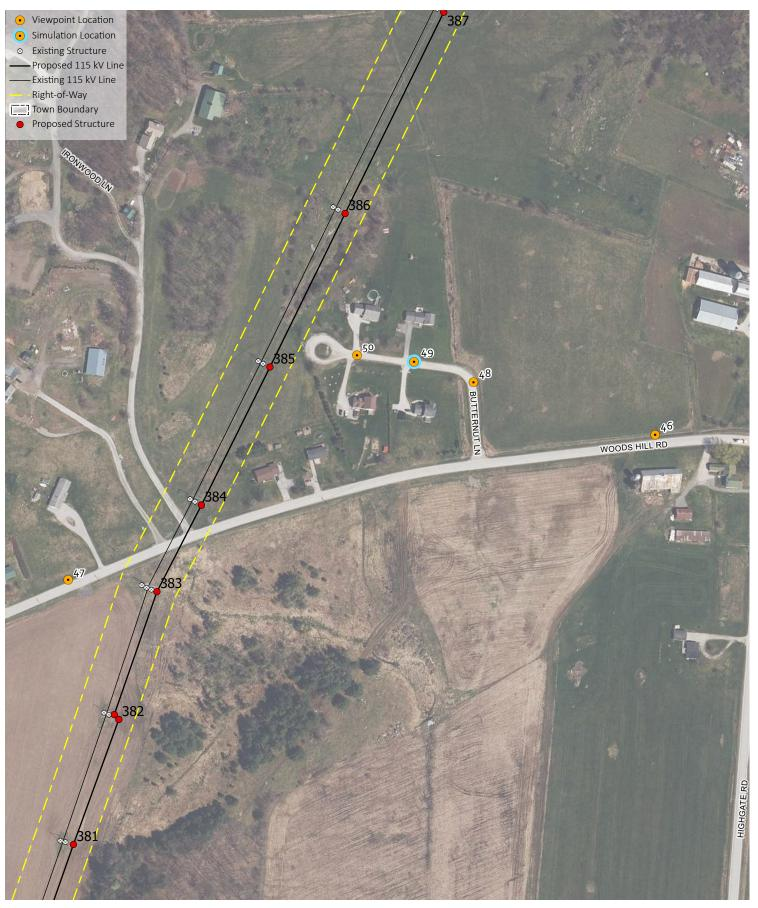


<u>Viewpoint 45:</u> Approximately 180° panoramic view from I-89 southbound, panning from northeast (left) to southwest (right). The orange rectangle represents the image below, which is captured with a 50mm lens.



<u>Viewpoint 45:</u> View from I-89 southbound looking southeast (50mm)





VELCO Franklin County Line Upgrade - MAP 15: Woods Hill Road / Butternut Lane Corridor Crossing - Swanton, VT







<u>Viewpoint 46:</u> Approximately 180° panoramic view from Woods Hill Road, panning from southwest (left) to northeast (right). The orange rectangle represents the image below, which is captured with a 50mm lens.



Viewpoint 46: View from Woods Hill Road looking northwest (50mm)





<u>Viewpoint 47:</u> Approximately 180° panoramic view from Woods Hill Road, panning from northeast (left) to southwest (right). The orange rectangle represents the image below, which is captured with a 50mm lens.



Viewpoint 47: View from Woods Hill Road looking northeast. (50mm)





<u>Viewpoint 48:</u> Approximately 180° panoramic view from Butternut Lane, panning from southwest (left) to northeast (right). The orange rectangle represents the image below, which is captured with a 50mm lens.



Viewpoint 48: View from Butternut Lane looking northwest. (50mm)




<u>Viewpoint 49:</u> Approximately 180° panoramic view from Butternut Lane, panning from southwest (left) to northeast (right). The orange rectangle represents the image below, which is captured with a 50mm lens.



Viewpoint 49: View from Butternut Lane looking northwest. (50mm)





<u>Viewpoint 49:</u> Approximately 180° panoramic view from Butternut Lane, panning from southwest (left) to northeast (right). The orange rectangle represents the image below, which is captured with a 50mm lens.



Viewpoint 49: View from Butternut Lane looking northwest. (50mm)

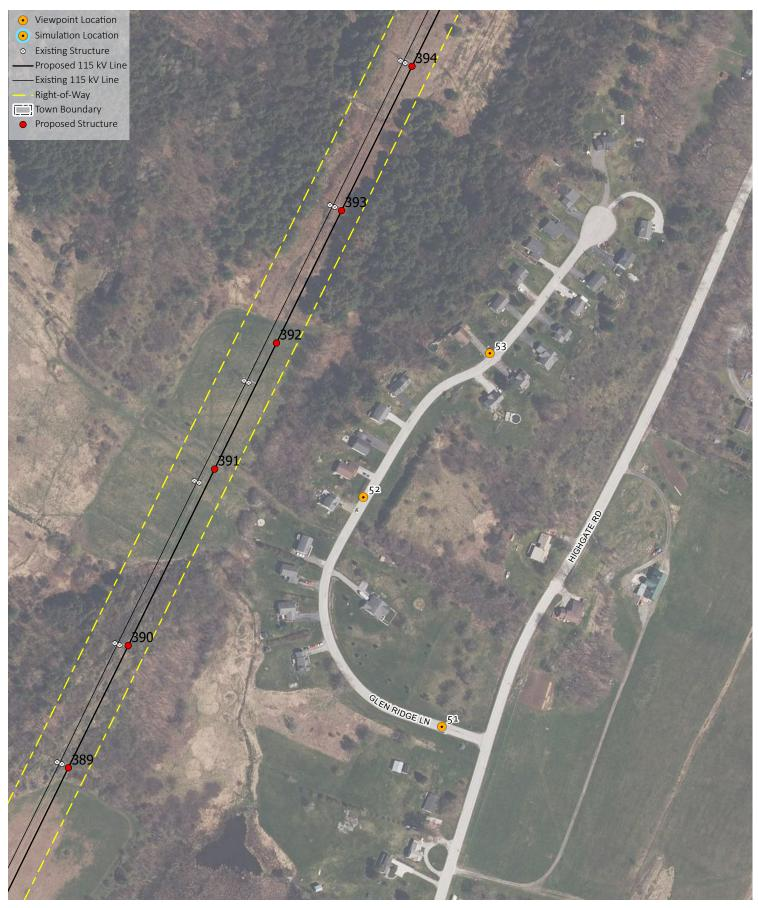




<u>Viewpoint 50:</u> Approximately 180° panoramic view from Butternut Lane, panning from southwest (left) to northeast (right). The orange rectangle represents the image below, which is captured with a 50mm lens.



Viewpoint 50: View from Butternut Lane looking north at existing vegetation northwest of Butternut Lane (24mm)



VELCO Franklin County Line Upgrade - MAP 16: Glen Ridge Lane - Swanton, VT








<u>Viewpoint 51:</u> Approximately 180° panoramic view from Glen Ridge Lane, panning from southwest (left) to northeast (right). The orange rectangle represents the image below, which is captured with a 50mm lens.



Viewpoint 51: View from Glen Ridge Lane looking northwest. (50mm)





<u>Viewpoint 52:</u> Approximately 180° panoramic view from Glen Ridge Lane, panning from southeast (left) to northwest (right). The orange rectangle represents the image below, which is captured with a 50mm lens.



Viewpoint 52: View from Glen Ridge Lane looking southwest. (50mm)





<u>Viewpoint 53:</u> Approximately 180° panoramic view from Glen Ridge Lane, panning from southeast (left) to northwest (right). The orange rectangle represents the image below, which is captured with a 50mm lens.

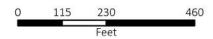


Viewpoint 53: View from Glen Ridge Lane looking southwest. (50mm)





VELCO Franklin County Line Upgrade - MAP 17: Baker Road - Highgate, VT







<u>Viewpoint 54:</u> Approximately 180° panoramic view from Baker Road, panning from northeast (left) to southwest (right). The orange rectangle represents the image below, which is captured with a 50mm lens.



Viewpoint 54: View from Baker Road looking southwest. (50mm)





<u>Viewpoint 55:</u> Approximately 180° panoramic view from Highgate Road, panning from southeast (left) to northwest (right). The orange rectangle represents the image below, which is captured with a 50mm lens.



<u>Viewpoint 55:</u> View from the Highgate Road bridge looking southwest. (50mm)





<u>Viewpoint 56:</u> Approximately 180° panoramic view from the Portage Trail, panning from south (left) to north (right). The orange rectangle represents the image below, which is captured with a 50mm lens.



<u>Viewpoint 56:</u> View from the Portage Trail looking northwest. (50mm)





<u>Viewpoint 57:</u> Approximately 180° panoramic view from the Portage Trail, panning from northeast (left) to southwest (right). The orange rectangle represents the image below, which is captured with a 50mm lens.



Viewpoint 57: View from the Portage Trail looking south. (50mm)



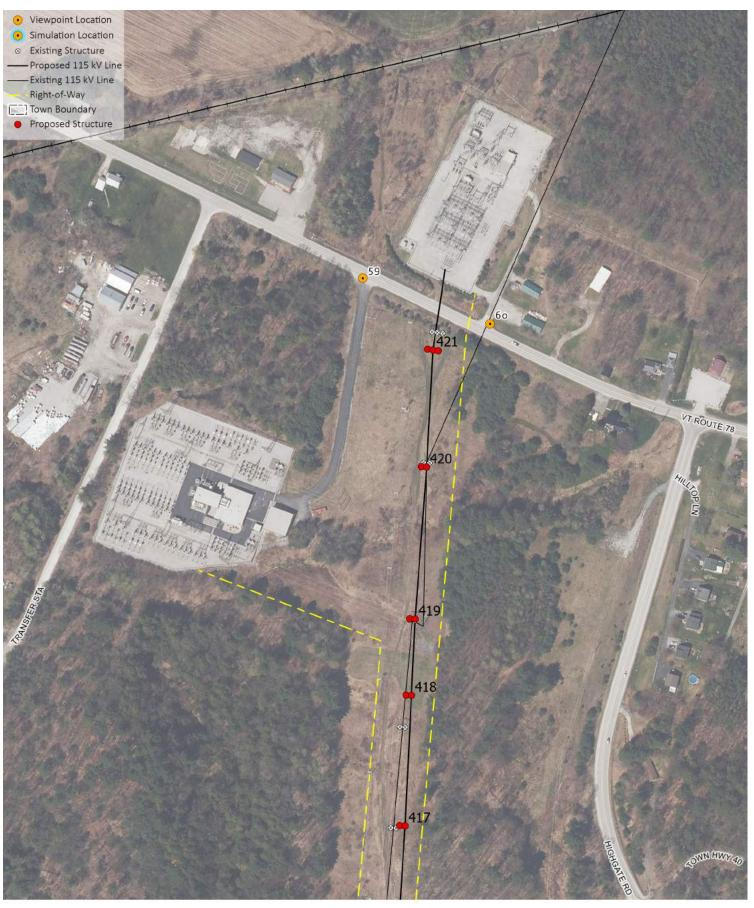


<u>Viewpoint 58:</u> Approximately 180° panoramic view from the Portage Trail & Boat Launch, panning from north (left) to south (right). The orange rectangle represents the image below, which is captured with a 50mm lens.

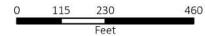


Viewpoint 58: View from the Portage Trail & Boat Launch looking soth. (50mm)





VELCO Franklin County Line Upgrade - MAP 18: VT Route 78 Corridor Crossing - Highgate, VT





Viewpoint 59: Approximately 180° panoramic view from VT Route 78, panning from north (left) to south (right). The orange rectangle represents the image below, which is captured with a 50mm lens.



Viewpoint 59: View from VT Route 78 looking east. (50mm)





<u>Viewpoint 60:</u> Approximately 180° panoramic view from VT Route 78, panning from south (left) to north (right). The orange rectangle represents the image below, which is captured with a 50mm lens.



Viewpoint 60: View from VT Route 78 looking west. (50mm)

